

Disclaimer Mexican experience in the establishment of outer limit of the continental shelf in respect of the "The views expressed herein are solely those of the author and Western Polygon in the Gulf of Mexico do not necessarily reflect the views of the Commission on the Limits of the Continental Shelf." Internal code of conduct for members of the Commission on Galo Carrera the Limits of the Continental Shelf, Section 6 (CLCS/47, 8 Scientific Adviser September 2005) Mexican Ministry of Foreign Affairs xican experience in the establishment of outer limit of the continental If in respect of the Western Polycon in the Gulf of Mexico Extension of the CS and NOP Semir xican experience in the establishment of outer limit of the continental If in respect of the Western Polygon in the Gulf of Mexico Extension of the CS and NOP Sem Tokyo, Japan, 9 February 201: Tokyo, Japan, 9 February 2011 2 1 Overview Article 76 · Provisions contained in article 76 of and Annex II to UNCLOS. Paragraph 1: Definition of the continental shelf The preparation of the submission of Mexico to the CLCS. Paragraphs 2 to 6: Establishment of the outer limit The Partial Submission of Mexico in the Western Polygon of the Gulf Delineation of the outer limit Paragraph 7: of Mexico. The consideration of the Submission by the CLCS. Paragraph 8: Obligation to submit information to the CLCS The management of the extended shelf: laws, policies and sustainable Paragraph 9: Deposit with the SG of the UN of information development. Without prejudice to the question of Paragraph 10: delimitation sican experience in the establishment of outer limit of the continental If in respect of the Western Polyzon in the Gulf of Mexico sican experience in the establishment of outer limit of the continental If in respect of the Western Polygon in the Gulf of Mexico Extension of the CS and NOP Seminar Tokyo, Japan, 9 February 2011 Extension of the CS and NOP Ser Tokyo, Japan, 9 Febru 3 Δ



	Annex II
Article 1:	Obligation to create the CLCS.
Article 2:	Composition numbers, expertise, nationality and service in their personal capacity. Election, term of tenure and expenses.
Article 3:	Functions of the CLCS. Cooperation with competent international organizations.
Article 4:	Obligation to submit information on the limits to the CLCS along with supporting scientific and technical data within 10 years and names of CLCS advisers.
Article 5:	Function by way of sub-commissions.
can experience in the	e establishment of outer limit of the continental Extension of the CS and NOP Semina

The Preparation of the Submission of Mexico

- A decentralized technical committee of Mexican institutions under the Spanish acronym PLACA was appointed to prepare the submission.
- The diplomatic, policy, legal, scientific and technical coordination of the project was conducted from the Ministry of Foreign Affairs.
- Each member institution was responsible to fund the costs relating to the data collection and data processing relevant to the preparation of the submission from their own budgets.

Extension of the CS and NOP Seminar Tokyo, Japan, 9 February 2011

7

 National Institute of Statistics, Geography and Informatics (INEGI Petróleos Mexicanos (PEMEX)

 Mexican experience in the establishment of outer limit of the continental shelf in respect of the Western Polygonin the Gulf of Mexico

 Extension of the CS and NOP Ser Tokyo, Japan, 9 February

Annex II (cont.)

Article 6: Subcommission Recommendations to Commission and two thirds majority vote. Article 7: Obligation of coastal States to establish the outer limits in accordance with article 76 (8) and their own national procedures. In case of disagreement, a coastal State can make a new or revised Submission. Article 8: Article 9: Without prejudice to the question of delimitation. ican experience in the establishment of outer limit of the continental f in respect of the Western Polygon in the Gulfof Mexico Extension of the CS and NOP Semi Tokyo, Japan, 9 February 201 6 Mexican institutions responsible for the preparation of the partial submission from 2004 to 2007. Coordinating Agency:


Ministry of Foreign Affairs (SRE)

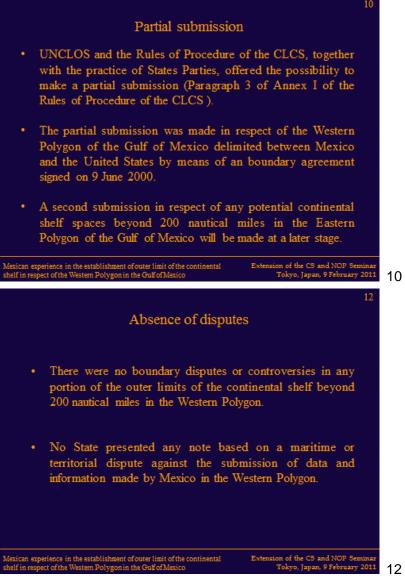
Assisting Agencies:

Ministry of Energy (SENER) Ministry of the Navy (SEMAR) National Institute of Statistics, Geography and Informatics (INEGI) Petróleos Mexicanos (PEMEX)


y 2011 8




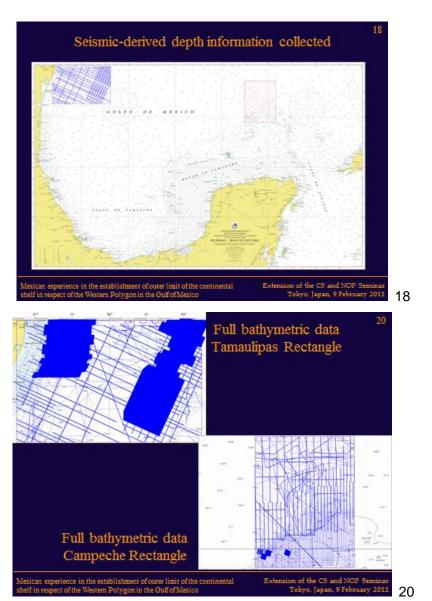


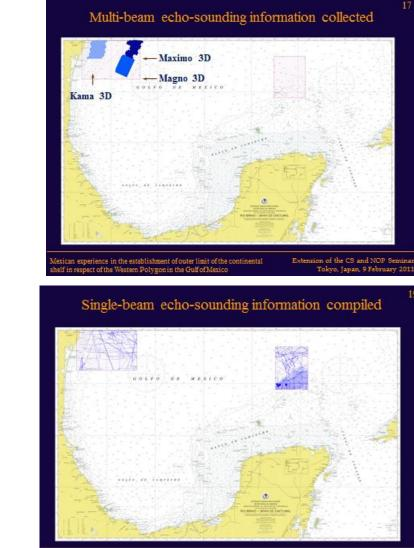












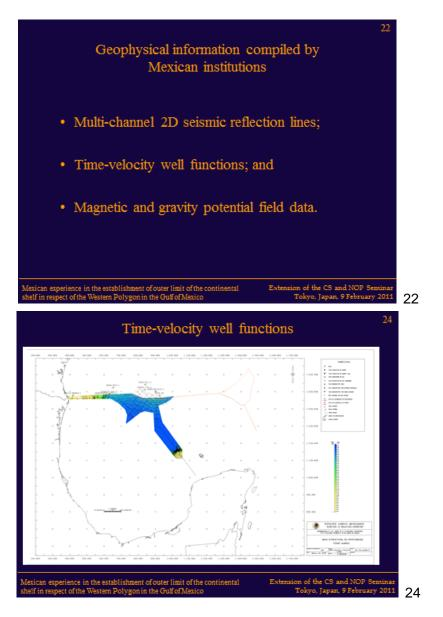
17

Maxican experience in the establishment of outer limit of the continental shelf in respect of the Western Polygon in the Gulf of Mexico Tokyo, Japan, 9 February 2011 10




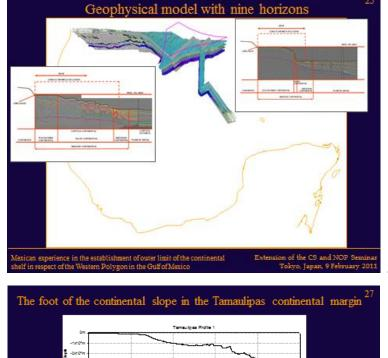


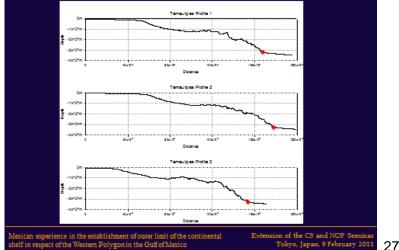
Bathymetric models GOLFO SE MEXICO Extension of the CS and NOP Semin exican experience in the establishment of outer limit of the continental 21 elf in respect of the Western Polygon in the Gulf of Mexico Multi-channel two-dimensional seismic reflection lines Line 2 Line 60 Line 8 fexican experience in the establishment of outer limit of the continental helf in respect of the Western Polygon in the Gulf of Mexico Extension of the CS and NOP Semin Tokyo, Japan, 9 February 2011 23 Seminar on Extension of the Continental Shelf and National Ocean Policy - lessons learnt from precedent cases of establishing the limits on the basis of recommendations - (Feb. 9, 2011)





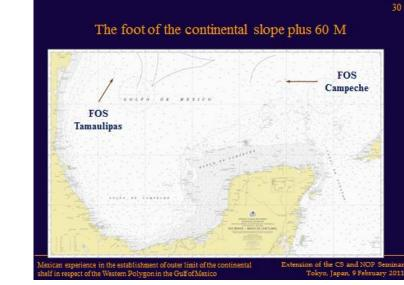






26

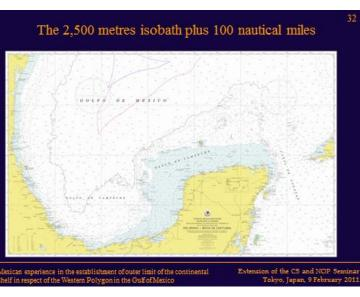


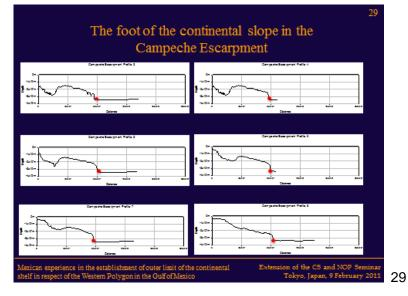





32


30







Scorn Policy Research Foundation



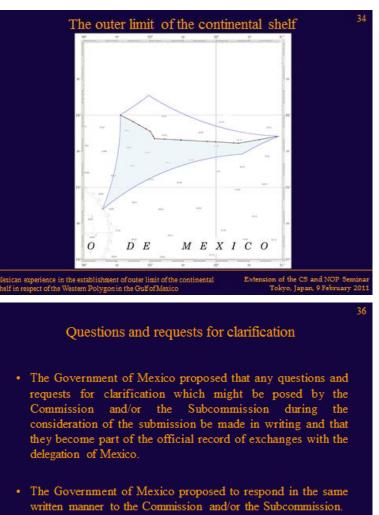
Confidentiality

- With the exception of Part I of the submission of Mexico, which contained the Executive Summary, Parts II and III were confidential;
- Part II of the submission, which contained the Main Body, was confidential but members of the Commission could consider it outside of the GIS laboratories designated for the work conducted by the Commission and/or its Subcommission; and
- Part III of the submission, which contained all Supporting Data, was confidential in the strictest sense of the term and it was not allowed to circulate in whole or in part outside of the GIS laboratories designated for the work conducted by the Commission and/or its Subcommission.

Extension of the CS and NOP Seminar Tokyo, Japan, 9 February 2011 35

33

Seminar on Extension of the Continental Shelf and National Ocean Policy - lessons learnt from precedent cases of establishing the limits on the basis of recommendations - (Feb. 9, 2011)



exican experience in the establishment of outer limit of the continental elf in respect of the Western Polygon in the Gulf of Mexico Extension of the CS and NOP Seminar Tokyo, Japan, 9 February 2011

34

36



The consideration of the Submission by the CLCS

- The Submission was made on 13 December 2007.
- The presentation of the Submission was made before the CLCS at its 21st Session on 1 April 2008.
- The CLCS established a sub-commission of seven members : Mr. Astiz (Vice-Chairman), Mr. Croker, Mr. Kazmin, Mr. Pimentel (Vice-Chairman), Mr. Rajan, Mr. Rosette and Mr. Tamaki (Chairman).
- The Subcommission requested clarifications in a letter dated 5 September 2008, and Mexico replied 9 March 2009 with an amendment to its submission.
- The Recommendations were adopted unanimously by the CLCS on 31 March 2009.

Mexican experience in the establishment of outer limit of the continental shelf in respect of the Western Polygon in the Gulf of Mexico

The management of the extended shelf: sustainable development

- Sustainable development of the deep parts of the Gulf of Mexico is a high policy priority for the Government of Mexico.
- Programs are underway for its study and research, particularly with a focus on environmental and hydrocarbon exploration.
- · Challenges to Mexico:
 - Investment and technological development for deep water environmental control and hydrocarbon exploitation; and
 - The preparation of a second Partial Submission to the CLCS in the region of the Eastern Polygon, still to be bilaterally delimited with Cuba and the U.S.A.

Extension of the CS and NOP Seminar Tokyo, Japan, 9 February 2011 39

Extension of the CS and NOP Seminar Tokyo, Japan, 9 February 2011 37

39

The management of the extended shelf: laws and policies

- Mexico deposited with the Secretary-General of the UN charts and relevant information, including geodetic data, permanently describing the outer limits of its continental shelf in a document dated 19 May 2009.
- The Secretary-General gave due publicity thereto in the DOALOS 2010 Bulletin of the Law of the Sea 71, pp. 32-33.
- All national laws and regulations pertaining to the continental shelf up to 200 M have been applied *mutatis mutandis* up to the outer limit of the continental shelf extended beyond 200 M in the Western Polygon.

exican experience in the establishment of outer limit of the continental self in respect of the Western Polygon in the Gulf of Mexico Extension of the CS and NOP Seminar Tokyo, Japan, 9 February 2011 38